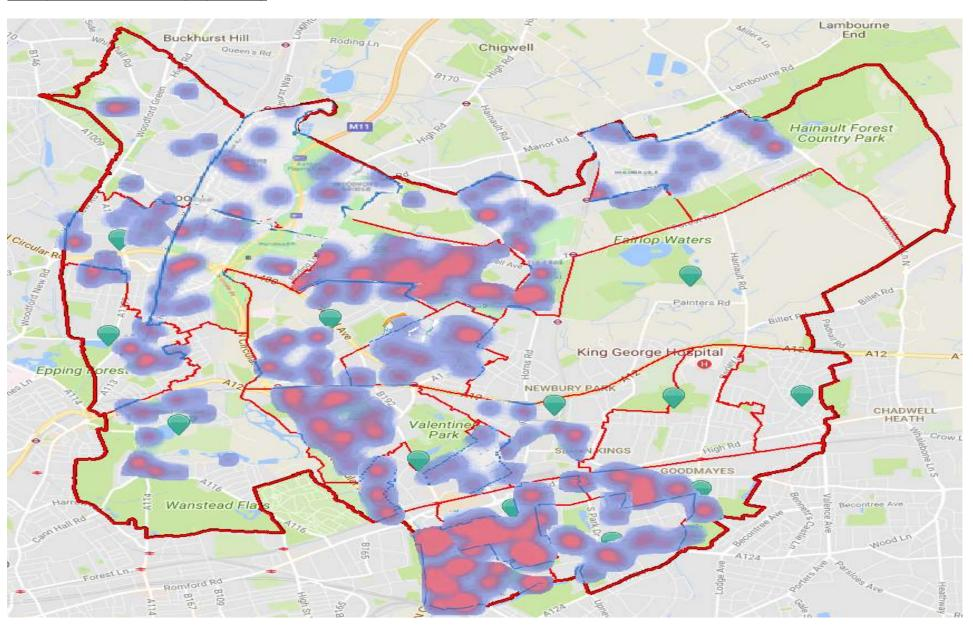
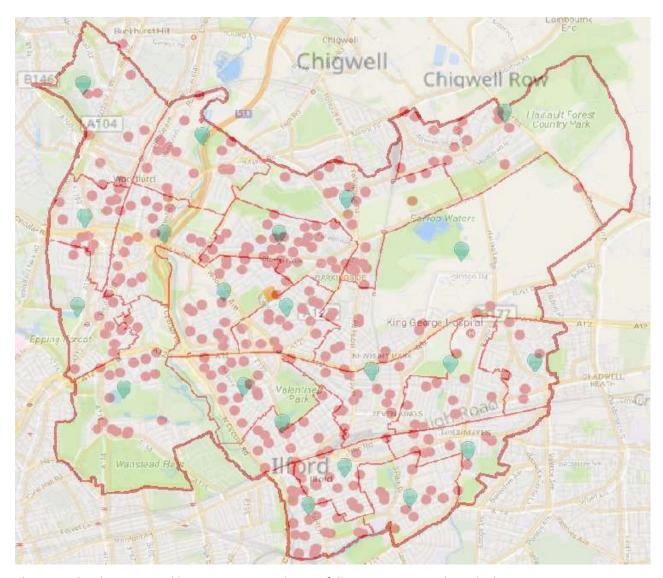
Burglary for Redbridge
January 2018

Title	Residential Burglary Heatmap for Redbridge
Summary/Purpose	A heatmap and hotspot map showing burglary in January 2018 across
	Redbridge. To help with discussions and decision making on crime
	reduction and prevention.
Author	Kartik Parekh
Date Created	March 2018

January 2018 - Residential Burglary Heatmap



January 2018 - Burglary Hotspots

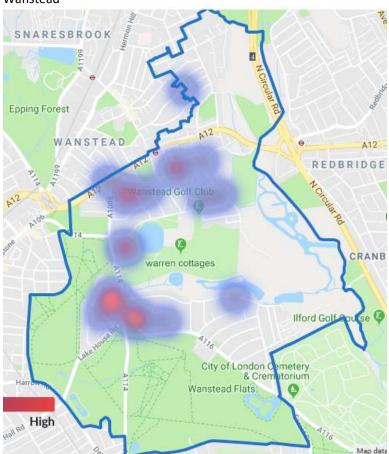


This image has been created by superimposing the two following images to show the hotspots:

- 1. The ward map as displayed on the Redbridge Council website as at 19th March 2018
- 2. The map of burglary hotspots from the "Revealed: Redbridge's top 10 most crime-ridden streets" article by Aaron Walawalkar and Alex Shaw Published in the Ilford Recorder on 16th March 2018

Ward Breakdown

Wanstead



Clementswood

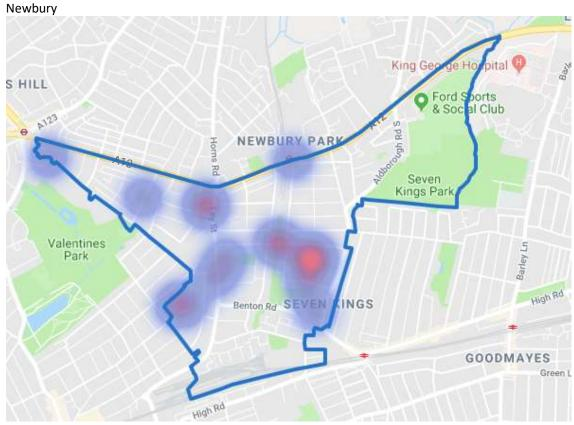


Goodmayes



Barkingside

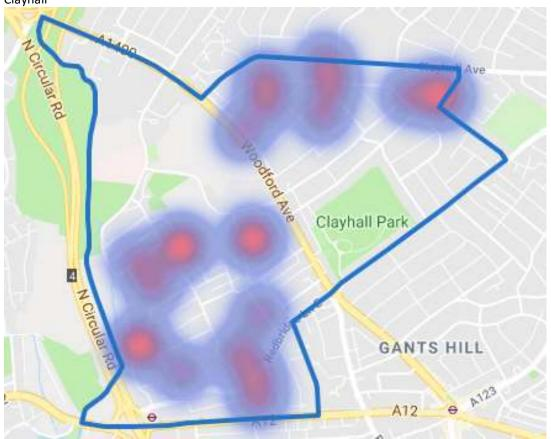




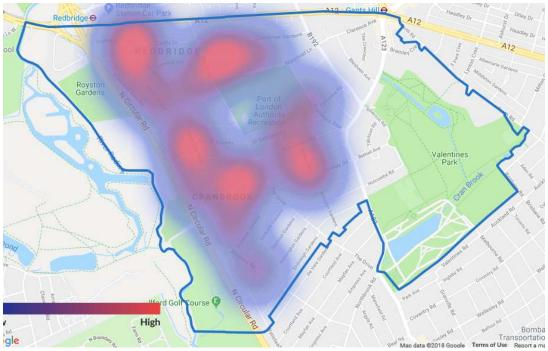
Snaresbrook



Clayhall



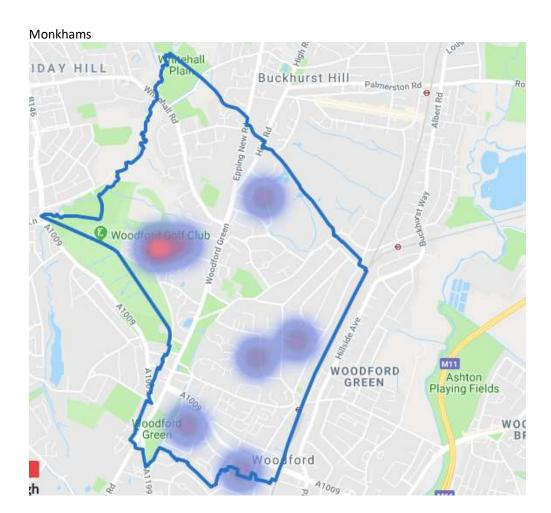
Cranbrook



Mayfield Cricklefield Stadium Abbatsford P Kilmartin Rd een Ln Goodmayes Golfe Rd Lane Allotments South Park Water Ln Parkers Goodmaye Park Recreatio Ground Loxford Ln Loxford Lane Allotments Barking Sporthouse ond Gym High ALK

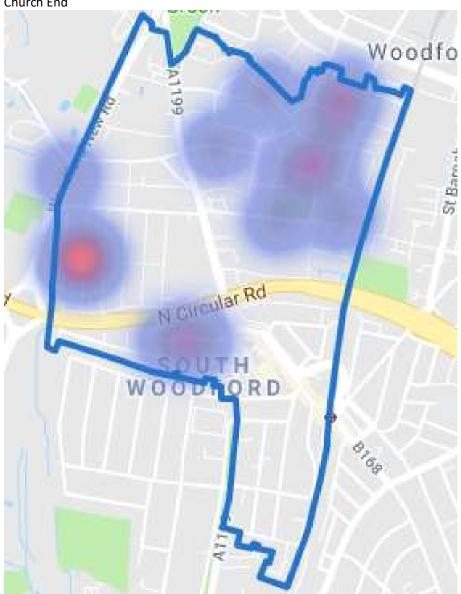
Valentines



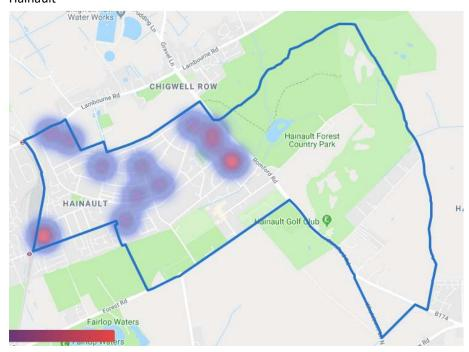




Church End



Hainault



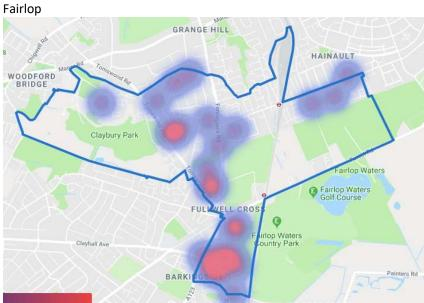
Loxford



Fulwell







No data could be obtained from the Metropolitan Police source listed in the appendix for the following Redbridge wards:

- Aldborough
- Chadwell
- Seven Kings
- Ilford Town Centre

Whilst data may be available from alternative sources for the four wards listed above, they were not considered to ensure consistency of the information presented.

<u>Appendix</u>

List of Sources

The Metropolitan Police Service	https://www.met.police.uk/your-area/
London Borough of Redbridge	https://my.redbridge.gov.uk/map/wards
Ilford Recorder	http://www.ilfordrecorder.co.uk/news/crime-court/revealed-
	redbridge-s-top-10-most-crime-ridden-streets-1-5437000